

India Meteorological Department (Ministry of Earth Sciences)

HOURLY UPDATE ON CYCLONIC STORM 'YAAS'

BULLETIN NO. 27

DATE: 26-05-2021

TIME OF ISSUE: 2330 HRS IST


DATE/TIME (IST) OF OBSERVATION	BASED ON 26-05-2021 (2230 HRS IST)
LOCATION	THE CYCLONIC STORM 'YAAS' (PRONOUNCED AS 'YASS') LAY CENTRED
LATITUDE/LONGITUDE	AT 2230 HRS IST OF THE 26 TH MAY, 2021 OVER SOUTH JHARKHAND
	NEAR LATITUDE 22.3°N AND LONGITUDE 85.9°E, ABOUT 100 KM WEST-
	NORTHWEST OF BARIPADA AND 130 KM SOUTH SOUTH-EAST OF
	RANCHI.
CURRENT INTENSITY	60-70 KMPH GUSTING TO 80 KMPH
NEAR CENTRE	
PAST MOVEMENT	MOVED NORTHWESTWARDS WITH A SPEED OF ABOUT 13 KMPH DURING
	PAST 06 HOURS.
FORECAST MOVEMENT	IT IS LIKELY TO MOVE FURTHER NORTHWESTWARDS AND WEAKEN
AND INTENSITY	GRADUALLY INTO A DEEP DEPRESSION DURING NEXT 2 HOURS OVER
	JHARKHAND.
FORECAST RAINFALL	ODISHA: LIGHT TO MODERATE RAINFALL AT MOST PLACES WITH HEAVY TO VERY HEAVY RAINS AT A FEW PLACES OVER NORTH INTERIOR ODISHA DURING NEXT 12 HOURS. WEST BENGAL: LIGHT TO MODERATE RAINFALL AT MOST PLACES WITH HEAVY TO VERY HEAVY RAINFALL AT ISOLATED PLACES OVER MEDINIPUR, JHARGRAM, BANKURA DURING NEXT 12 HOURS. JHARKHAND: LIGHT TO MODERATE RAINFALL AT MOST PLACES WITH HEAVY TO VERY HEAVY RAINFALL AND EXTREMELY HEAVY FALLS AT ISOLATED PLACES DURING NEXT 24 HOURS.
FORECAST WIND SPEED (KMPH)	WIND SPEED WILL DECREASE GRADUALLY BECOMING 55-65 KMPH GUSTING TO 75 KMPH DURING 3 HOURS OVER JHARKHAND AND ADJOINING NORTH ODISHA.

Copy to: ACWC Kolkata/ Chennai/ CWC Bhubaneswar/CWC Visakhapatnam

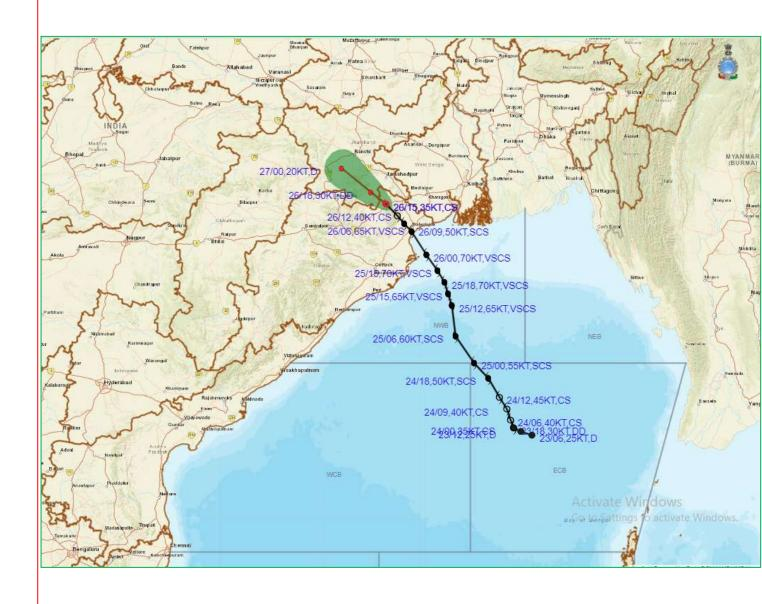
SAT : INSAT-3D IMG IMG_TIR1_TEMP 10.8 um 26-05-2021/(1700 to 1726) GMT 26-05-2021/(2230 to 2256) IST



L1C Mercator

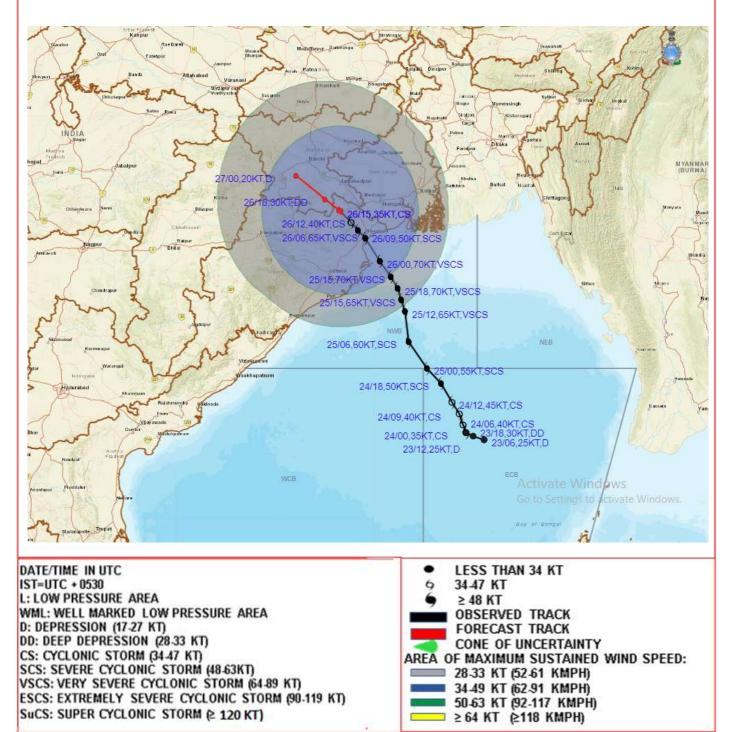


OBSERVED AND FORECAST TRACK ALONGWITH CONE OF UNCERTAINITY OF CYCLONIC STORM "YAAS" OVER NORTH INTERIOR ODISHA AND ADJOINING JHARKHAND BASED ON 1500 UTC OF 26th MAY, 2021



DATE/TIME IN UTC LESS THAN 34 KT IST=UTC + 0530 L: LOW PRESSURE AREA 34.47 KT WML: WELL MARKED LOW PRESSURE AREA ≥ 48 KT D: DEPRESSION (17-27 KT) DD: DEEP DEPRESSION (28-33 KT) **OBSERVED TRACK** CS: CYCLONIC STORM (34-47 KT) SCS: SEVERE CYCLONIC STORM (48-63KT) VSCS: VERY SEVERE CYCLONIC STORM (64-89 KT) FORECAST TRACK ESCS: EXTREMELY SEVERE CYCLONIC STORM (90-119 KT) CONE OF UNCERTAINTY SuCS: SUPER CYCLONIC STORM (2 120 KT)

OBSERVED AND FORECAST TRACK ALONGWITH QUADRANT WIND DISTRIBUTION OF CYCLONIC STORM "YAAS" OVER NORTH INTERIOR ODISHA AND ADJOINING JHARKHAND BASED ON 1500 UTC OF 26th MAY, 2021



IMPACT OVER THE SEA			
MSW (knot/kmph)	Impact	Action	
28-33 (52-61)	Very rough seas	Total suspension of fishing operations	
34-49 (62-91)	High to very high seas	Total suspension of fishing operations	
50-63 (92-117)	Very high seas	Total suspension of fishing operations	
≥ 64 (≥118)	Phenomenal	Total suspension of fishing operations	